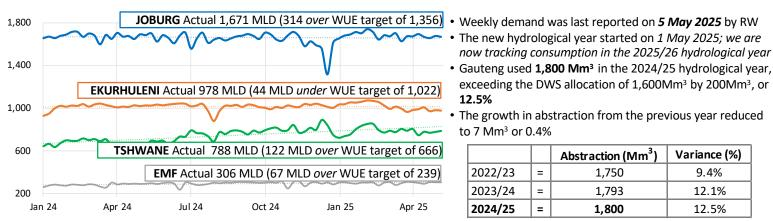
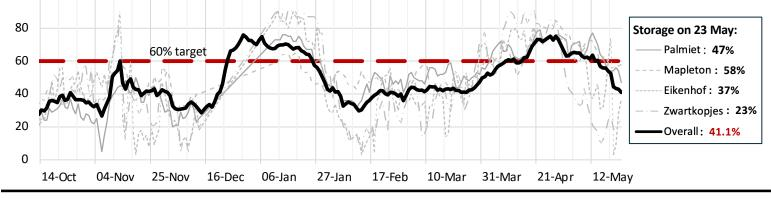
WEEKLY UPDATE: GAUTENG WATER SECURITY DASHBOARD

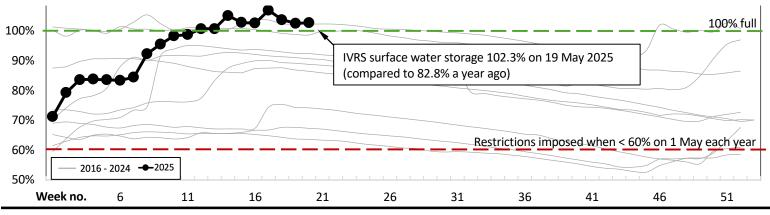
1) WEEKLY CONSUMPTION DATA FOR JOBURG, TSHWANE, EKURHULENI METROS & EMFULENI



2) % OF WATER STORAGE IN THE 4 MAIN STRATEGIC RAND WATER RESERVOIRS: The overall target reservoir storage level is 60% (red dotted line), at which point the system has sufficient pressure to feed the entire area, and water outages are less likely. The overall storage level has dropped to 41%. Reservoir levels will be under pressure with planned shutdowns over the coming weeks which will put further pressure on water supply. *Please continue to use water sparingly to allow the system to build up reserves.*



3) IVRS SYSTEM STATUS: The 10-year view of combined surface water storage shows that the system is above average for this time of year, still more than 100%. The Vaal Dam decreased to 108.1% for the week to Tuesday. The overall system has remained above 100% full. The weather forecast for the next week shows more cool temperatures with less rain across Gauteng.



4) METRO YEAR TO DATE (YTD) LEAK REPORTING: The metros are working together to ensure that comparable data is reported here. The size and complexity of the water reticulation systems also varies between metros as well as between suburbs within each metro. Note that data discrepancies may be caused by frequent duplicate leak reporting (when many customers report the same leak), as well as a delay in the admin process to close the notification once repairs are complete. This can result in inaccuracies in the backlog reflected.

